

# MICHIGAN ASTHMA ATLAS:

Prevalence, Hospitalization, & Mortality by Counties & Regions among Michigan Adults & Children



### Michigan Asthma Atlas Overview

### Introduction

Asthma is a chronic respiratory condition that is often characterized by difficulty in breathing, coughing, tightness of the chest, airflow limitation, and inflammation and hyperresponsiveness of the airways. Although asthma cannot be cured, asthma symptoms can be reduced through proper management and care.

Michigan has a high burden of asthma. As of 2016, Michigan had the sixth highest prevalence rate (10.9%)<sup>1</sup> of current asthma among adults compared to other US states.

This report details the distribution of asthma across Michigan counties and prosperity regions by several asthma indicators, including current asthma prevalence, lifetime asthma prevalence, asthma hospitalizations rates, and asthma mortality rates.

### **Table of Contents**

Data Sources and Methods
Map of Michigan with County Names 3
Adult Lifetime Asthma Prevalence 4
Adult Current Asthma Prevalence
Map of Michigan with Prosperity Regions 6
Adult Asthma Hospitalizations
Child Asthma Hospitalizations
Asthma-Related Deaths

### **Purpose**

Asthma does not impact Michigan residents equally, therefore, the purpose of this report is to show the geographic distribution of asthma prevalence, asthma hospitalizations, and asthma-related deaths by county or prosperity region throughout Michigan. The distribution of asthma is further presented for each asthma indicator by different demographic groups or healthcare access across the state.

More information related to information and data on asthma can be found at www.Michigan.gov/asthma.

**Suggested citation:** Barth O, Anderson B. Michigan Asthma Atlas: Asthma Prevalence, Hospitalization, and Mortality by Counties and Prosperity Regions among Michigan Adults and Children. Lansing, MI: Michigan Department of Health and Human Services, Lifecourse Epidemiology and Genomics Division, January 2019.

### Michigan Asthma Atlas Data & Methods

The maps in this report were prepared in ArcGIS using data from the Michigan Behavioral Risk Factor Survey (MiBRFSS), the Michigan Inpatient Database, and the Michigan Resident Death Files. Below are the asthma indicator definitions, outlier calculation details, and data sources.

### Lifetime Asthma

Lifetime asthma prevalence is defined as the percentage of respondents who report that they have ever been told by a doctor, nurse, or health professional that they have asthma.

**Source:** MiBRFSS 2012-2016<sup>2</sup>

### **Asthma Hospitalization**

Asthma hospitalization refers to Michigan residents that were hospitalized with a primary discharge diagnosis of asthma (ICD-9-CM = 493.XX). Hospitalization rates are age-adjusted to the 2000 US population by the direct standardization method and are reported as the rate per 10,000 individuals.

**Source:** Michigan Inpatient Database 2010-2014<sup>3</sup>

### **Current Asthma**

Current asthma prevalence is defined as the percentage of respondents who report that they have ever has asthma and still have asthma.

**Source:** MiBRFSS 2012-2016<sup>2</sup>

### **Asthma Mortality**

Asthma mortality or asthma-related deaths refer to deaths in which the underlying cause death reported was asthma (ICD-9-CM = 493.XX). Mortality rates are age-adjusted to the 2000 US population by the direct standardization method and are reported as the rate per 10,000 individuals.

Source: Michigan Resident Death Files 2010-2014<sup>4</sup>

### **Outliers**

In this report, an outlier is any county or prosperity region with an asthma indicator that is abnormally high. Counties and regions are considered to be outliers if the asthma indicator is greater than the outlier cutoff of Q3+ 1.5\*IQR, where Q3 refers to the third quartile and IQR refers to the interquartile range (Q3-Q1). These counties and regions are outlined in either red or yellow in the maps.

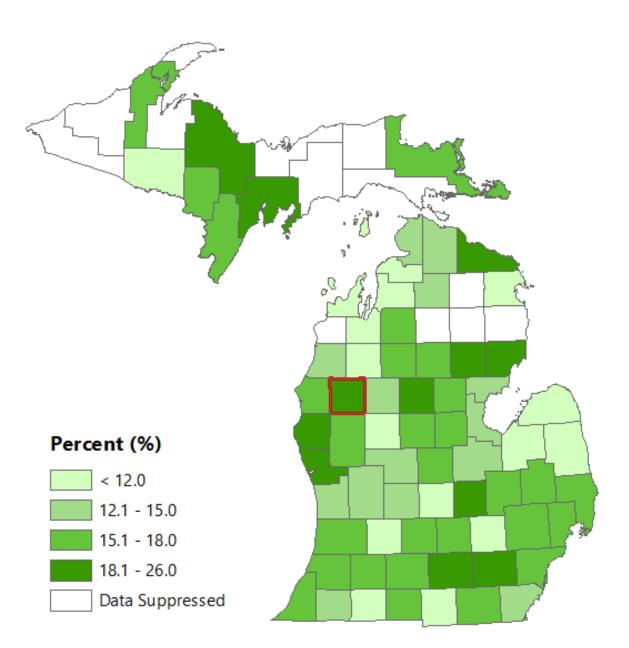
### **Data Sources**

- <sup>1</sup> Centers for Disease Control and Prevention, National Center for Chronic Disease Prevention and Health Promotion, Division of Population Health, BRFSS Prevalence & Trends Data [online]. 2016. https://www.cdc.gov/brfss/brfssprevalence/.
- <sup>2</sup> Michigan Behavioral Risk Factor Survey. 2016. Michigan Department of Health and Human Services.
- <sup>3</sup> Michigan Inpatient Database. 2010-2014. Division for Vital Records and Health Statistics, Michigan Department of Health and Human Services.
- <sup>4</sup> Michigan Resident Death Files. 2010-2014. Division for Vital Records and Health Statistics, Michigan Department of Health and Human Services.

## **Map of Michigan with County Names**



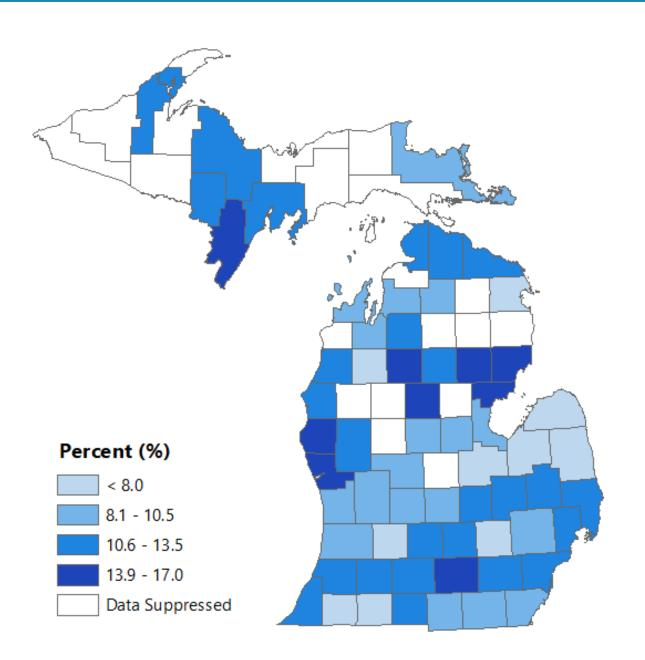
### **Adult Lifetime Asthma Prevalence**



County         Percent (%)         County         Percent (%)           Alcona         -         Lake         24.7 *           Alger         -         Lapeer         15.9           Allegan         15.9         Leelanau         11.7           Alpena         10.5         Lenawee         16.6           Antrim         10.7         Livingston         11.6           Arenac         14.7         Luce         -           Baraga         -         Mackinac         -           Barry         11.3         Macomb         16.1           Bary         14.1         Manistee         14.0           Berzie         -         Marquette         20.2           Berrien         15.7         Mason         15.7           Branch         16.4         Mecosta         12.0           Calhoun         16.3         Menominee         16.7           Cass         12.6         Midland         15.5           Charlevoix         10.4         Missaukee         17.5           Charlevoix         10.4         Missaukee         17.5           Cheboygan         14.8         Montroen         14.4	Prevalence	of Lifetime	Asthma Among	Adults a,b
Alger         -         Lapeer         15.9           Allegan         15.9         Leelanau         11.7           Alpena         10.5         Lenawee         16.6           Antrim         10.7         Livingston         11.6           Arenac         14.7         Luce         -           Baraga         -         Mackinac         -           Barry         11.3         Macomb         16.1           Bay         14.1         Manistee         14.0           Benzie         -         Marquette         20.2           Berrien         15.7         Mason         15.7           Branch         16.4         Mecosta         12.0           Calhoun         16.3         Menominee         16.7           Cass         12.6         Midland         15.5           Charlevoix         10.4         Missaukee         17.5           Charlevoix         10.4         Missaukee         17.5           Charlevoix         10.4         Missaukee         17.5           Charlevoix         10.4         Missaukee         17.5           Charlevoix         10.4         Mortonee         14.4	County	Percent (%)	County	Percent (%)
Allegan         15.9         Leelanau         11.7           Alpena         10.5         Lenawee         16.6           Antrim         10.7         Livingston         11.6           Arenac         14.7         Luce         -           Baraga         -         Mackinac         -           Barry         11.3         Macomb         16.1           Bay         14.1         Manistee         14.0           Benzie         -         Marquette         20.2           Berrien         15.7         Mason         15.7           Branch         16.4         Mecosta         12.0           Calhoun         16.3         Menominee         16.7           Cass         12.6         Midland         15.5           Charlevoix         10.4         Missaukee         17.5           Charlevoix         10.4         Missaukee         17.5           Cheboygan         14.8         Monroe         14.4           Chippewa         15.7         Montcalm         12.1           Clare         21.8         Montmorency         -           Clinton         11.9         Muskegon         18.7 <td< td=""><td>Alcona</td><td>-</td><td>Lake</td><td>24.7 *</td></td<>	Alcona	-	Lake	24.7 *
Alpena         10.5         Lenawee         16.6           Antrim         10.7         Livingston         11.6           Arenac         14.7         Luce         -           Baraga         -         Mackinac         -           Barry         11.3         Macomb         16.1           Bay         14.1         Manistee         14.0           Benzie         -         Marquette         20.2           Berrien         15.7         Mason         15.7           Branch         16.4         Mecosta         12.0           Calhoun         16.3         Menominee         16.7           Cass         12.6         Midland         15.5           Charlevoix         10.4         Missaukee         17.5           Charlevoix         10.4         Missaukee         17.5           Cheboygan         14.8         Monroe         14.4           Chippewa         15.7         Montcalm         12.1           Clare         21.8         Montmorency         -           Clinton         11.9         Muskegon         18.7           Crawford         -         Newaygo         16.6           De	Alger	-	Lapeer	15.9
Antrim         10.7         Livingston         11.6           Arenac         14.7         Luce         -           Baraga         -         Mackinac         -           Barry         11.3         Macomb         16.1           Bay         14.1         Manistee         14.0           Benzie         -         Marquette         20.2           Berrien         15.7         Mason         15.7           Branch         16.4         Mecosta         12.0           Calhoun         16.3         Menominee         16.7           Cass         12.6         Midland         15.5           Charlevoix         10.4         Missaukee         17.5           Cheboygan         14.8         Monroe         14.4           Chippewa         15.7         Montcalm         12.1           Clare         21.8         Montmorency         -           Clinton         11.9         Muskegon         18.7           Crawford         -         Newaygo         16.6           Delta         20.5         Oakland         15.5           Dickinson         18.0         Oceana         19.0           Eaton </td <td>Allegan</td> <td>15.9</td> <td>Leelanau</td> <td>11.7</td>	Allegan	15.9	Leelanau	11.7
Arenac         14.7         Luce         -           Baraga         -         Mackinac         -           Barry         11.3         Macomb         16.1           Bay         14.1         Manistee         14.0           Benzie         -         Marquette         20.2           Berrien         15.7         Mason         15.7           Branch         16.4         Mecosta         12.0           Calhoun         16.3         Menominee         16.7           Cass         12.6         Midland         15.5           Charlevoix         10.4         Missaukee         17.5           Charlevoix         10.4         Missaukee         17.5           Chaeboygan         14.8         Monroe         14.4           Chippewa         15.7         Montcalm         12.1           Clare         21.8         Montmorency         -           Clinton         11.9         Muskegon         18.7           Crawford         -         Newaygo         16.6           Delta         20.5         Oakland         15.5           Dickinson         18.0         Oceana         19.0           Eat	Alpena	10.5	Lenawee	16.6
Baraga         -         Mackinac         -           Barry         11.3         Macomb         16.1           Bay         14.1         Manistee         14.0           Benzie         -         Marquette         20.2           Berrien         15.7         Mason         15.7           Branch         16.4         Mecosta         12.0           Calhoun         16.3         Menominee         16.7           Cass         12.6         Midland         15.5           Challoun         16.3         Menominee         16.7           Cass         12.6         Midland         15.5           Challoun         16.3         Menominee         16.7           Cass         12.6         Midland         15.5           Challoun         16.3         Montmore         14.4           Challoun         15.5         Montmore         14.4           Cheboygan         14.8         Montmore         14.4           Cheboygan         15.7         Montcalm         12.1           Clare         21.8         Montmore         14.4           Chippewa         15.7         Montmore         18.7	Antrim	10.7	Livingston	11.6
Barry         11.3         Macomb         16.1           Bay         14.1         Manistee         14.0           Benzie         -         Marquette         20.2           Berrien         15.7         Mason         15.7           Branch         16.4         Mecosta         12.0           Calhoun         16.3         Menominee         16.7           Cass         12.6         Midland         15.5           Charlevoix         10.4         Missaukee         17.5           Charlevoix         10.4         Missaukee         17.5           Cheboygan         14.8         Monroe         14.4           Chippewa         15.7         Montalm         12.1           Clare         21.8         Montmorency         -           Clinton         11.9         Muskegon         18.7           Crawford         -         Newaygo         16.6           Delta         20.5         Oakland         15.5           Dickinson         18.0         Oceana         19.0           Eaton         15.6         Ogemaw         19.1           Emmet         14.8         Ontonagon         - <t< td=""><td>Arenac</td><td>14.7</td><td>Luce</td><td>-</td></t<>	Arenac	14.7	Luce	-
Bay         14.1         Manistee         14.0           Benzie         -         Marquette         20.2           Berrien         15.7         Mason         15.7           Branch         16.4         Mecosta         12.0           Calhoun         16.3         Menominee         16.7           Cass         12.6         Midland         15.5           Charlevoix         10.4         Missaukee         17.5           Cheboygan         14.8         Monroe         14.4           Chippewa         15.7         Montalm         12.1           Clare         21.8         Montmorency         -           Clinton         11.9         Muskegon         18.7           Crawford         -         Newaygo         16.6           Delta         20.5         Oakland         15.5           Dickinson         18.0         Oceana         19.0           Eaton         15.6         Ogemaw         19.1           Emmet         14.8         Ontonagon         -           Genesee         15.7         Oscoda         -           Gogebic         -         Otsego         13.0           Grand Tr	Baraga	-	Mackinac	-
Benzie         -         Marquette         20.2           Berrien         15.7         Mason         15.7           Branch         16.4         Mecosta         12.0           Calhoun         16.3         Menominee         16.7           Cass         12.6         Midland         15.5           Charlevoix         10.4         Missaukee         17.5           Charlevoix         10.4         Missaukee         18.7           Crarlevoix         11.9         Muskegon         18.7           Clare         20.5         Oakland         15.5           Dickinson         18.0         Oceana<	Barry	11.3	Macomb	16.1
Berrien         15.7         Mason         15.7           Branch         16.4         Mecosta         12.0           Calhoun         16.3         Menominee         16.7           Cass         12.6         Midland         15.5           Charlevoix         10.4         Missaukee         17.5           Cheboygan         14.8         Monroe         14.4           Chippewa         15.7         Montcalm         12.1           Clare         21.8         Montmorency         -           Clinton         11.9         Muskegon         18.7           Crawford         -         Newaygo         16.6           Delta         20.5         Oakland         15.5           Dickinson         18.0         Oceana         19.0           Eaton         15.6         Ogemaw         19.1           Emmet         14.8         Ontonagon         -           Genesee         15.7         Oscoola         13.9           Gladwin         16.5         Oscoola         -           Gogebic         -         Otsego         13.0           Grand Traverse         12.0         Ottawa         13.7	Bay	14.1	Manistee	14.0
Branch         16.4         Mecosta         12.0           Calhoun         16.3         Menominee         16.7           Cass         12.6         Midland         15.5           Charlevoix         10.4         Missaukee         17.5           Cheboygan         14.8         Monroe         14.4           Chippewa         15.7         Montcalm         12.1           Clare         21.8         Montmorency         -           Clinton         11.9         Muskegon         18.7           Crawford         -         Newaygo         16.6           Delta         20.5         Oakland         15.5           Dickinson         18.0         Oceana         19.0           Eaton         15.6         Ogemaw         19.1           Emmet         14.8         Ontonagon         -           Genesee         15.7         Oscoola         13.9           Gladwin         16.5         Oscoda         -           Gogebic         -         Otsego         13.0           Grand Traverse         12.0         Ottawa         13.7           Gratiot         17.9         Presque Isle         18.9	Benzie	-	Marquette	20.2
Calhoun       16.3       Menominee       16.7         Cass       12.6       Midland       15.5         Charlevoix       10.4       Missaukee       17.5         Cheboygan       14.8       Monroe       14.4         Chippewa       15.7       Montcalm       12.1         Clare       21.8       Montmorency       -         Clinton       11.9       Muskegon       18.7         Crawford       -       Newaygo       16.6         Delta       20.5       Oakland       15.5         Dickinson       18.0       Oceana       19.0         Eaton       15.6       Ogemaw       19.1         Emmet       14.8       Ontonagon       -         Genesee       15.7       Oscoda       -         Gogebic       -       Otsego       13.0         Grand Traverse       12.0       Ottawa       13.7         Gratiot       17.9       Presque Isle       18.9         Hillsdale       12.0       Roscommon       17.4         Houghton       16.2       Saginaw       13.0         Huron       10.0       St Clair       16.1         Ingham	Berrien	15.7	Mason	15.7
Cass         12.6         Midland         15.5           Charlevoix         10.4         Missaukee         17.5           Cheboygan         14.8         Monroe         14.4           Chippewa         15.7         Montcalm         12.1           Clare         21.8         Montmorency         -           Clinton         11.9         Muskegon         18.7           Crawford         -         Newaygo         16.6           Delta         20.5         Oakland         15.5           Dickinson         18.0         Oceana         19.0           Eaton         15.6         Ogemaw         19.1           Emmet         14.8         Ontonagon         -           Genesee         15.7         Oscoda         -           Genesee         15.7         Oscoda         -           Gogebic         -         Otsego         13.0           Grand Traverse         12.0         Ottawa         13.7           Gratiot         17.9         Presque Isle         18.9           Hillsdale         12.0         Roscommon         17.4           Houghton         16.2         Saginaw         13.0	Branch	16.4	Mecosta	12.0
Charlevoix         10.4         Missaukee         17.5           Cheboygan         14.8         Monroe         14.4           Chippewa         15.7         Montcalm         12.1           Clare         21.8         Montmorency         -           Clinton         11.9         Muskegon         18.7           Crawford         -         Newaygo         16.6           Delta         20.5         Oakland         15.5           Dickinson         18.0         Oceana         19.0           Eaton         15.6         Ogemaw         19.1           Emmet         14.8         Ontonagon         -           Genesee         15.7         Osceola         13.9           Gladwin         16.5         Oscoda         -           Gogebic         -         Otsego         13.0           Grand Traverse         12.0         Ottawa         13.7           Gratiot         17.9         Presque Isle         18.9           Hillsdale         12.0         Roscommon         17.4           Houghton         16.2         Saginaw         13.0           Huron         10.0         St Clair         16.1	Calhoun	16.3	Menominee	16.7
Cheboygan       14.8       Monroe       14.4         Chippewa       15.7       Montcalm       12.1         Clare       21.8       Montmorency       -         Clinton       11.9       Muskegon       18.7         Crawford       -       Newaygo       16.6         Delta       20.5       Oakland       15.5         Dickinson       18.0       Oceana       19.0         Eaton       15.6       Ogemaw       19.1         Emmet       14.8       Ontonagon       -         Genesee       15.7       Oscoda       -         Gladwin       16.5       Oscoda       -         Gogebic       -       Otsego       13.0         Grand Traverse       12.0       Ottawa       13.7         Gratiot       17.9       Presque Isle       18.9         Hillsdale       12.0       Roscommon       17.4         Houghton       16.2       Saginaw       13.0         Huron       10.0       St Clair       16.1         Ingham       17.9       St Joseph       10.1         Ionia       14.6       Sanilac       11.2         Iosco       20.	Cass	12.6	Midland	15.5
Chippewa         15.7         Montcalm         12.1           Clare         21.8         Montmorency         -           Clinton         11.9         Muskegon         18.7           Crawford         -         Newaygo         16.6           Delta         20.5         Oakland         15.5           Dickinson         18.0         Oceana         19.0           Eaton         15.6         Ogemaw         19.1           Emmet         14.8         Ontonagon         -           Genesee         15.7         Osceola         13.9           Gladwin         16.5         Oscoda         -           Gogebic         -         Otsego         13.0           Grand Traverse         12.0         Ottawa         13.7           Gratiot         17.9         Presque Isle         18.9           Hillsdale         12.0         Roscommon         17.4           Houghton         16.2         Saginaw         13.0           Huron         10.0         St Clair         16.1           Ingham         17.9         St Joseph         10.1           Ionia         14.6         Sanilac         11.2	Charlevoix	10.4	Missaukee	17.5
Clare         21.8         Montmorency         -           Clinton         11.9         Muskegon         18.7           Crawford         -         Newaygo         16.6           Delta         20.5         Oakland         15.5           Dickinson         18.0         Oceana         19.0           Eaton         15.6         Ogemaw         19.1           Emmet         14.8         Ontonagon         -           Genesee         15.7         Oscoda         -           Gladwin         16.5         Oscoda         -           Gogebic         -         Otsego         13.0           Grand Traverse         12.0         Ottawa         13.7           Gratiot         17.9         Presque Isle         18.9           Hillsdale         12.0         Roscommon         17.4           Houghton         16.2         Saginaw         13.0           Huron         10.0         St Clair         16.1           Ingham         17.9         St Joseph         10.1           Ionia         14.6         Sanilac         11.2           Iosco         20.5         Schoolcraft         -           <	Cheboygan	14.8	Monroe	14.4
Clinton         11.9         Muskegon         18.7           Crawford         -         Newaygo         16.6           Delta         20.5         Oakland         15.5           Dickinson         18.0         Oceana         19.0           Eaton         15.6         Ogemaw         19.1           Emmet         14.8         Ontonagon         -           Genesee         15.7         Osceola         13.9           Gladwin         16.5         Oscoda         -           Gogebic         -         Otsego         13.0           Grand Traverse         12.0         Ottawa         13.7           Gratiot         17.9         Presque Isle         18.9           Hillsdale         12.0         Roscommon         17.4           Houghton         16.2         Saginaw         13.0           Huron         10.0         St Clair         16.1           Ingham         17.9         St Joseph         10.1           Ionia         14.6         Sanilac         11.2           Iosco         20.5         Schoolcraft         -           Iron         10.4         Shiawassee         18.1	Chippewa	15.7	Montcalm	12.1
Crawford         -         Newaygo         16.6           Delta         20.5         Oakland         15.5           Dickinson         18.0         Oceana         19.0           Eaton         15.6         Ogemaw         19.1           Emmet         14.8         Ontonagon         -           Genesee         15.7         Osceola         13.9           Gladwin         16.5         Oscoda         -           Gogebic         -         Otsego         13.0           Grand Traverse         12.0         Ottawa         13.7           Gratiot         17.9         Presque Isle         18.9           Hillsdale         12.0         Roscommon         17.4           Houghton         16.2         Saginaw         13.0           Huron         10.0         St Clair         16.1           Ingham         17.9         St Joseph         10.1           Ionia         14.6         Sanilac         11.2           Iosco         20.5         Schoolcraft         -           Iron         10.4         Shiawassee         18.1           Isabella         16.5         Tuscola         11.0	Clare	21.8	Montmorency	-
Delta         20.5         Oakland         15.5           Dickinson         18.0         Oceana         19.0           Eaton         15.6         Ogemaw         19.1           Emmet         14.8         Ontonagon         -           Genesee         15.7         Oscoda         -           Gladwin         16.5         Oscoda         -           Gogebic         -         Otsego         13.0           Grand Traverse         12.0         Ottawa         13.7           Gratiot         17.9         Presque Isle         18.9           Hillsdale         12.0         Roscommon         17.4           Houghton         16.2         Saginaw         13.0           Huron         10.0         St Clair         16.1           Ingham         17.9         St Joseph         10.1           Ionia         14.6         Sanilac         11.2           Iosco         20.5         Schoolcraft         -           Iron         10.4         Shiawassee         18.1           Isabella         16.5         Tuscola         11.0           Jackson         21.3         Van Buren         16.8	Clinton	11.9	Muskegon	18.7
Dickinson         18.0         Oceana         19.0           Eaton         15.6         Ogemaw         19.1           Emmet         14.8         Ontonagon         -           Genesee         15.7         Osceola         13.9           Gladwin         16.5         Oscoda         -           Gogebic         -         Otsego         13.0           Grand Traverse         12.0         Ottawa         13.7           Gratiot         17.9         Presque Isle         18.9           Hillsdale         12.0         Roscommon         17.4           Houghton         16.2         Saginaw         13.0           Huron         10.0         St Clair         16.1           Ingham         17.9         St Joseph         10.1           Ionia         14.6         Sanilac         11.2           Iosco         20.5         Schoolcraft         -           Iron         10.4         Shiawassee         18.1           Isabella         16.5         Tuscola         11.0           Jackson         21.3         Van Buren         16.8           Kalamazoo         17.0         Washtenaw         19.5	Crawford	-	Newaygo	16.6
Eaton         15.6         Ogemaw         19.1           Emmet         14.8         Ontonagon         -           Genesee         15.7         Osceola         13.9           Gladwin         16.5         Oscoda         -           Gogebic         -         Otsego         13.0           Grand Traverse         12.0         Ottawa         13.7           Gratiot         17.9         Presque Isle         18.9           Hillsdale         12.0         Roscommon         17.4           Houghton         16.2         Saginaw         13.0           Huron         10.0         St Clair         16.1           Ingham         17.9         St Joseph         10.1           Ionia         14.6         Sanilac         11.2           Iosco         20.5         Schoolcraft         -           Iron         10.4         Shiawassee         18.1           Isabella         16.5         Tuscola         11.0           Jackson         21.3         Van Buren         16.8           Kalamazoo         17.0         Washtenaw         19.5           Kalkaska         15.6         Wayne         17.7      <	Delta	20.5	Oakland	15.5
Emmet         14.8         Ontonagon         -           Genesee         15.7         Osceola         13.9           Gladwin         16.5         Oscoda         -           Gogebic         -         Otsego         13.0           Grand Traverse         12.0         Ottawa         13.7           Gratiot         17.9         Presque Isle         18.9           Hillsdale         12.0         Roscommon         17.4           Houghton         16.2         Saginaw         13.0           Huron         10.0         St Clair         16.1           Ingham         17.9         St Joseph         10.1           Ionia         14.6         Sanilac         11.2           Iosco         20.5         Schoolcraft         -           Iron         10.4         Shiawassee         18.1           Isabella         16.5         Tuscola         11.0           Jackson         21.3         Van Buren         16.8           Kalamazoo         17.0         Washtenaw         19.5           Kalkaska         15.6         Wayne         17.7           Kent         14.1         Wexford         7.8 <td>Dickinson</td> <td>18.0</td> <td>Oceana</td> <td>19.0</td>	Dickinson	18.0	Oceana	19.0
Genesee         15.7         Osceola         13.9           Gladwin         16.5         Oscoda         -           Gogebic         -         Otsego         13.0           Grand Traverse         12.0         Ottawa         13.7           Gratiot         17.9         Presque Isle         18.9           Hillsdale         12.0         Roscommon         17.4           Houghton         16.2         Saginaw         13.0           Huron         10.0         St Clair         16.1           Ingham         17.9         St Joseph         10.1           Ionia         14.6         Sanilac         11.2           Iosco         20.5         Schoolcraft         -           Iron         10.4         Shiawassee         18.1           Isabella         16.5         Tuscola         11.0           Jackson         21.3         Van Buren         16.8           Kalamazoo         17.0         Washtenaw         19.5           Kalkaska         15.6         Wayne         17.7           Kent         14.1         Wexford         7.8	Eaton	15.6	Ogemaw	19.1
Gladwin         16.5         Oscoda         -           Gogebic         -         Otsego         13.0           Grand Traverse         12.0         Ottawa         13.7           Gratiot         17.9         Presque Isle         18.9           Hillsdale         12.0         Roscommon         17.4           Houghton         16.2         Saginaw         13.0           Huron         10.0         St Clair         16.1           Ingham         17.9         St Joseph         10.1           Ionia         14.6         Sanilac         11.2           Iosco         20.5         Schoolcraft         -           Iron         10.4         Shiawassee         18.1           Isabella         16.5         Tuscola         11.0           Jackson         21.3         Van Buren         16.8           Kalamazoo         17.0         Washtenaw         19.5           Kalkaska         15.6         Wayne         17.7           Kent         14.1         Wexford         7.8	Emmet	14.8	Ontonagon	-
Gogebic         -         Otsego         13.0           Grand Traverse         12.0         Ottawa         13.7           Gratiot         17.9         Presque Isle         18.9           Hillsdale         12.0         Roscommon         17.4           Houghton         16.2         Saginaw         13.0           Huron         10.0         St Clair         16.1           Ingham         17.9         St Joseph         10.1           Ionia         14.6         Sanilac         11.2           Iosco         20.5         Schoolcraft         -           Iron         10.4         Shiawassee         18.1           Isabella         16.5         Tuscola         11.0           Jackson         21.3         Van Buren         16.8           Kalamazoo         17.0         Washtenaw         19.5           Kalkaska         15.6         Wayne         17.7           Kent         14.1         Wexford         7.8	Genesee	15.7	Osceola	13.9
Grand Traverse         12.0         Ottawa         13.7           Gratiot         17.9         Presque Isle         18.9           Hillsdale         12.0         Roscommon         17.4           Houghton         16.2         Saginaw         13.0           Huron         10.0         St Clair         16.1           Ingham         17.9         St Joseph         10.1           Ionia         14.6         Sanilac         11.2           Iosco         20.5         Schoolcraft         -           Iron         10.4         Shiawassee         18.1           Isabella         16.5         Tuscola         11.0           Jackson         21.3         Van Buren         16.8           Kalamazoo         17.0         Washtenaw         19.5           Kalkaska         15.6         Wayne         17.7           Kent         14.1         Wexford         7.8	Gladwin	16.5	Oscoda	-
Gratiot         17.9         Presque Isle         18.9           Hillsdale         12.0         Roscommon         17.4           Houghton         16.2         Saginaw         13.0           Huron         10.0         St Clair         16.1           Ingham         17.9         St Joseph         10.1           Ionia         14.6         Sanilac         11.2           Iosco         20.5         Schoolcraft         -           Iron         10.4         Shiawassee         18.1           Isabella         16.5         Tuscola         11.0           Jackson         21.3         Van Buren         16.8           Kalamazoo         17.0         Washtenaw         19.5           Kalkaska         15.6         Wayne         17.7           Kent         14.1         Wexford         7.8	Gogebic	-	Otsego	13.0
Hillsdale       12.0       Roscommon       17.4         Houghton       16.2       Saginaw       13.0         Huron       10.0       St Clair       16.1         Ingham       17.9       St Joseph       10.1         Ionia       14.6       Sanilac       11.2         Iosco       20.5       Schoolcraft       -         Iron       10.4       Shiawassee       18.1         Isabella       16.5       Tuscola       11.0         Jackson       21.3       Van Buren       16.8         Kalamazoo       17.0       Washtenaw       19.5         Kalkaska       15.6       Wayne       17.7         Kent       14.1       Wexford       7.8	Grand Traverse	12.0	Ottawa	13.7
Houghton       16.2       Saginaw       13.0         Huron       10.0       St Clair       16.1         Ingham       17.9       St Joseph       10.1         Ionia       14.6       Sanilac       11.2         Iosco       20.5       Schoolcraft       -         Iron       10.4       Shiawassee       18.1         Isabella       16.5       Tuscola       11.0         Jackson       21.3       Van Buren       16.8         Kalamazoo       17.0       Washtenaw       19.5         Kalkaska       15.6       Wayne       17.7         Kent       14.1       Wexford       7.8	Gratiot	17.9	Presque Isle	18.9
Huron     10.0     St Clair     16.1       Ingham     17.9     St Joseph     10.1       Ionia     14.6     Sanilac     11.2       Iosco     20.5     Schoolcraft     -       Iron     10.4     Shiawassee     18.1       Isabella     16.5     Tuscola     11.0       Jackson     21.3     Van Buren     16.8       Kalamazoo     17.0     Washtenaw     19.5       Kalkaska     15.6     Wayne     17.7       Kent     14.1     Wexford     7.8	Hillsdale	12.0	Roscommon	17.4
Ingham     17.9     St Joseph     10.1       Ionia     14.6     Sanilac     11.2       Iosco     20.5     Schoolcraft     -       Iron     10.4     Shiawassee     18.1       Isabella     16.5     Tuscola     11.0       Jackson     21.3     Van Buren     16.8       Kalamazoo     17.0     Washtenaw     19.5       Kalkaska     15.6     Wayne     17.7       Kent     14.1     Wexford     7.8	Houghton	16.2	Saginaw	13.0
Ionia       14.6       Sanilac       11.2         Iosco       20.5       Schoolcraft       -         Iron       10.4       Shiawassee       18.1         Isabella       16.5       Tuscola       11.0         Jackson       21.3       Van Buren       16.8         Kalamazoo       17.0       Washtenaw       19.5         Kalkaska       15.6       Wayne       17.7         Kent       14.1       Wexford       7.8	Huron	10.0	St Clair	16.1
losco         20.5         Schoolcraft         -           lron         10.4         Shiawassee         18.1           lsabella         16.5         Tuscola         11.0           Jackson         21.3         Van Buren         16.8           Kalamazoo         17.0         Washtenaw         19.5           Kalkaska         15.6         Wayne         17.7           Kent         14.1         Wexford         7.8	Ingham	17.9	St Joseph	10.1
Iron         10.4         Shiawassee         18.1           Isabella         16.5         Tuscola         11.0           Jackson         21.3         Van Buren         16.8           Kalamazoo         17.0         Washtenaw         19.5           Kalkaska         15.6         Wayne         17.7           Kent         14.1         Wexford         7.8	Ionia	14.6	Sanilac	11.2
Isabella       16.5       Tuscola       11.0         Jackson       21.3       Van Buren       16.8         Kalamazoo       17.0       Washtenaw       19.5         Kalkaska       15.6       Wayne       17.7         Kent       14.1       Wexford       7.8	losco	20.5	Schoolcraft	-
Jackson         21.3         Van Buren         16.8           Kalamazoo         17.0         Washtenaw         19.5           Kalkaska         15.6         Wayne         17.7           Kent         14.1         Wexford         7.8	Iron	10.4	Shiawassee	18.1
Kalamazoo       17.0       Washtenaw       19.5         Kalkaska       15.6       Wayne       17.7         Kent       14.1       Wexford       7.8	Isabella	16.5	Tuscola	11.0
Kalkaska         15.6         Wayne         17.7           Kent         14.1         Wexford         7.8	Jackson	21.3	Van Buren	16.8
Kent 14.1 Wexford 7.8	Kalamazoo	17.0	Washtenaw	19.5
	Kalkaska	15.6	Wayne	17.7
Keweenaw - State of Michigan 15.9	Kent	14.1		7.8
	Keweenaw	-	<b>State of Michigan</b>	15.9

<sup>&</sup>lt;sup>a</sup> Prevalence data taken from the 2012-2016 Michigan Behavioral Risk Factor Survey (MiBRFS). <sup>b</sup> County rate suppressed if sample size < 50 or if the relative standard error > 30. <sup>c</sup> Counties defined as outliers (see page 2) are outlined in red on the map and indicated by an asterisk in the table.

### **Adult Current Asthma Prevalence**



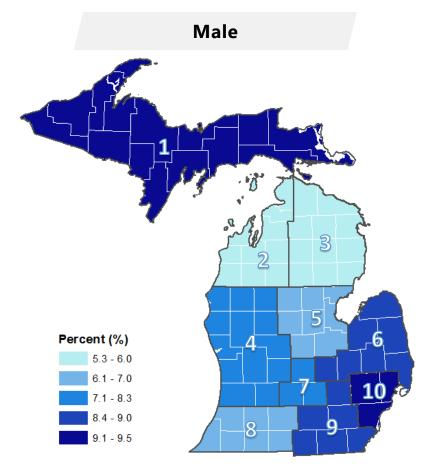
Prevalence	of Current A	Asthma Among A	Adults a,b
County	Percent (%)	County	Percent (%)
Alcona	-	Lake	-
Alger	-	Lapeer	11.8
Allegan	9.9	Leelanau	8.9
Alpena	7.4	Lenawee	8.5
Antrim	8.1	Livingston	7.9
Arenac	14.4	Luce	-
Baraga	-	Mackinac	-
Barry	6.6	Macomb	10.6
Bay	10.0	Manistee	12.4
Benzie	-	Marquette	11.9
Berrien	10.9	Mason	13.2
Branch	13.4	Mecosta	-
Calhoun	11.5	Menominee	15.9
Cass	7.3	Midland	9.6
Charlevoix	-	Missaukee	15.3
Cheboygan	11.0	Monroe	9.8
Chippewa	8.2	Montcalm	8.6
Clare	14.9	Montmorency	-
Clinton	8.1	Muskegon	13.9
Crawford	-	Newaygo	13.2
Delta	10.6	Oakland	10.3
Dickinson	12.6	Oceana	15.5
Eaton	12.6	Ogemaw	14.7
Emmet	11.2	Ontonagon	-
Genesee	11.9	Osceola	-
Gladwin	-	Oscoda	-
Gogebic	-	Otsego	9.3
Grand Traverse	8.9	Ottawa	8.3
Gratiot	-	Presque Isle	12.3
Hillsdale	8.6	Roscommon	10.6
Houghton	11.9	Saginaw	7.8
Huron	6.7	St Clair	11.8
Ingham	12.1	St Joseph	5.4
Ionia	9.1	Sanilac	6.1
losco	16.9	Schoolcraft	-
Iron	-	Shiawassee	13.0
Isabella	8.2	Tuscola	7.6
Jackson	14.0	Van Buren	13.5
Kalamazoo	12.1	Washtenaw	12.2
Kalkaska	12.0	Wayne	12.4
Kent	9.5	Wexford	6.4
Keweenaw	-	<b>State of Michigan</b>	10.9

<sup>&</sup>lt;sup>a</sup> Prevalence data taken from the 2012-2016 Michigan Behavioral Risk Factor Survey (MiBRFS). <sup>b</sup> County rate suppressed if sample size < 50 or if the relative standard error > 30.

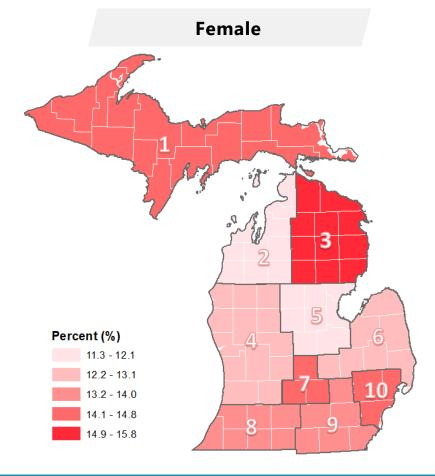


Note: To analyze the distribution of current asthma by demographics among Michigan residents, larger prosperity regions were used to minimize data suppression.

## **Adult Current Asthma by Sex**



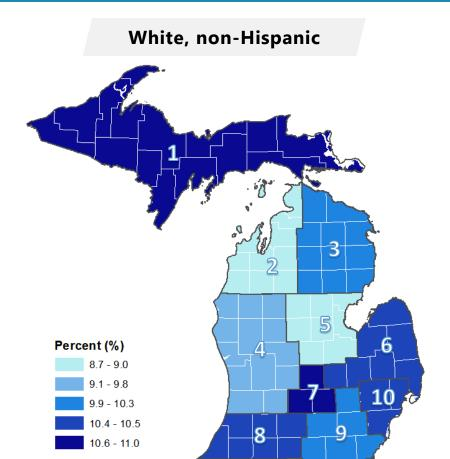
Prevalence of Current Asthma Among Male Adults <sup>a</sup>			
Prosperity Region	Percent (%)	Prosperity Region	Percent (%)
1 – Upper Peninsula	9.5	7 – South Central	7.5
2 – Northwest	6.0	8 – Southwest	7.0
3 – Northeast	5.3	9 – Southeast Michigan	8.4
4 – West Michigan	8.3	10 – Detroit Metro	9.1
5 – East Central Michigan	6.3		
6 – East Michigan	8.4	State of Michigan	8.2



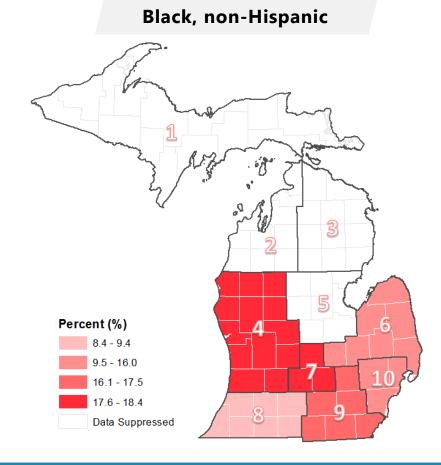
Prevalence of Current Asthma Among Female Adults <sup>a</sup>			
Prosperity Region	Percent (%)	Prosperity Region	Percent (%)
1 – Upper Peninsula	14.1	7 – South Central	14.7
2 – Northwest	12.1	8 – Southwest	13.6
3 – Northeast	15.8	9 – Southeast Michigan	13.4
4 – West Michigan	12.6	10 – Detroit Metro	14.4
5 – East Central Michigan	11.3		
6 – East Michigan	12.6	State of Michigan	13.6

Data Notes: a Prevalence data taken from the 2012-2016 Michigan Behavioral Risk Factor Survey (MiBRFS).

## **Adult Current Asthma by Race**



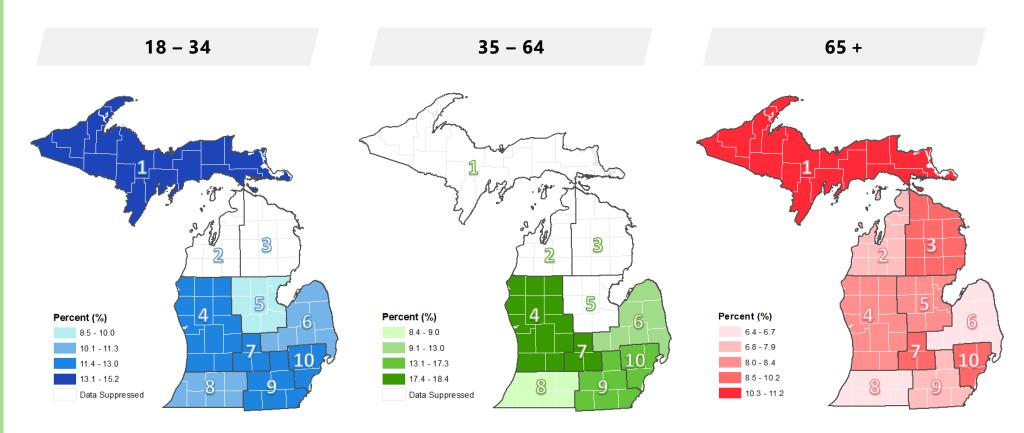
Duovalance of	Current Acthor	sa Amana White Adults a	h	
	Prevalence of Current Asthma Among White Adults a, b			
Prosperity Region	Percent (%)	Prosperity Region	Percent (%)	
1 – Upper Peninsula	11.0	7 – South Central	10.8	
2 – Northwest	8.7	8 – Southwest	10.4	
3 – Northeast	9.9	9 – Southeast Michigan	10.3	
4 – West Michigan	9.5	10 – Detroit Metro	10.4	
5 – East Central Michigan	8.7			
6 – East Michigan	10.4	State of Michigan	10.1	



Prevalence of Current Asthma Among Black Adults a, b			
Prosperity Region	Percent (%)	Prosperity Region	Percent (%)
1 – Upper Peninsula	-	7 – South Central	18.0
2 – Northwest	-	8 – Southwest	8.4
3 – Northeast	-	9 – Southeast Michigan	17.2
4 – West Michigan	18.4	10 – Detroit Metro	15.3
5 – East Central Michigan	-		
6 – East Michigan	9.5	State of Michigan	14.7

**Data Notes:** Data was suppressed for individuals identifying as "Hispanic" or "Other Race" due to small sample sizes. <sup>a</sup> Prevalence data taken from the 2012-2016 Michigan Behavioral Risk Factor Survey (MiBRFS). <sup>b</sup> Prosperity region rate suppressed if sample size < 50 or if the relative standard error > 30.

## **Adult Current Asthma by Age**



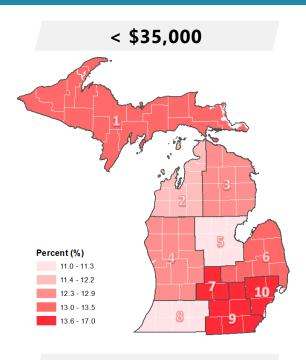
	Prevalence of Current Asthma Among Adults Between 18 and 34 Years of Age a,b			
Prosperity Region	Percent (%)	Prosperity Region	Percent (%)	
1 – Upper Peninsula	15.2	7 – South Central	12.7	
2 – Northwest	-	8 – Southwest	11.3	
3 – Northeast	-	9 – Southeast Michigan	12.5	
4 – West Michigan	13.0	10 – Detroit Metro	13.0	
5 – East Central Michigan	8.5			
6 – East Michigan	11.0	State of Michigan	12.3	

Prevalence of Current Asthma Among Adults Between 35 and 64 Years of Age <sup>a,b</sup>			
Prosperity Region	Percent (%)	Prosperity Region	Percent (%)
1 – Upper Peninsula	-	7 – South Central	18.0
2 – Northwest	-	8 – Southwest	8.4
3 – Northeast	-	9 – Southeast Michigan	17.2
4 – West Michigan	18.4	10 – Detroit Metro	15.3
5 – East Central Michigan	-		
6 – East Michigan	9.5	State of Michigan	14.7

Prevalence of Current Asthma Among Adults Over the Age of 65 a			
Prosperity Region	Percent (%)	Prosperity Region	Percent (%)
1 – Upper Peninsula	11.2	7 – South Central	9.8
2 – Northwest	7.7	8 – Southwest	6.7
3 – Northeast	9.8	9 – Southeast Michigan	7.9
4 – West Michigan	8.4	10 – Detroit Metro	10.2
5 – East Central Michigan	8.1		
6 – East Michigan	6.4	State of Michigan	8.9

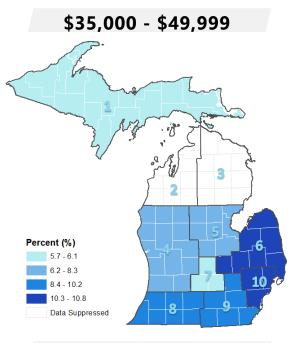
Data Notes: a Prevalence data taken from the 2012-2016 Michigan Behavioral Risk Factor Survey (MiBRFS). Prosperity region rate suppressed if sample size < 50 or if the relative standard error > 30.

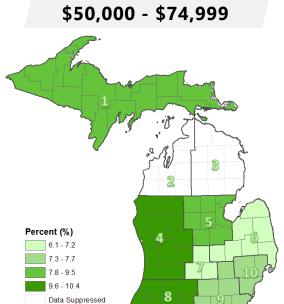
## **Adult Current Asthma by Household Income**



Prevalence of Current Asthma Among Adults With a Household Income of < \$35,000 a.			
Prosperity Region	Percent (%)	Prosperity Region	Percent (%)
1 – Upper Peninsula	13.5	7 – South Central	14.9
2 – Northwest	12.2	8 – Southwest	11.3
3 – Northeast	12.9	9 – Southeast Michigan	14.9
4 – West Michigan	12.7	10 – Detroit Metro	17
5 – East Central Michigan	11.0		
6 – East Michigan	13.4	State of Michigan	14.4
_		_	

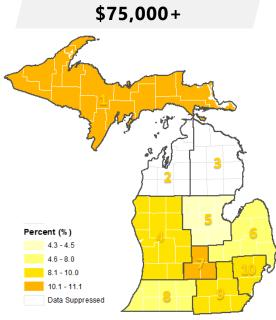
- East Central Michigan			
6 – East Michigan	13.4	State of Michigan	14.4
_		_	
Dunnel	an as of Comm	ant Asthura Amana	
		ent Asthma Among :ome of \$35,000 - \$49,999	a, b
Prosperity Region	Percent (%)	Prosperity Region	Percent (%)
1 – Upper Peninsula	5.7	7 – South Central	6.0
2 – Northwest	-	8 – Southwest	9.1
3 – Northeast	-	9 – Southeast Michigan	9.3
4 – West Michigan	8.2	10 – Detroit Metro	10.6
- East Central Michigan	7.2		
6 – East Michigan	10.8	State of Michigan	9.3





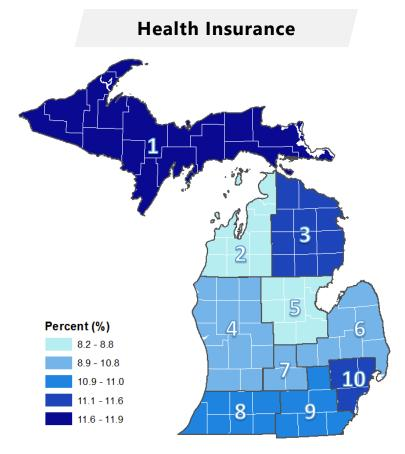
Prevalence of Current Asthma Among Adults With a Household Income of \$50,000 - \$74,999 <sup>a, b</sup>				
Percent (%)	Prosperity Region	Percent (%)		
9.5	7 – South Central	6.1		
-	8 – Southwest	9.9		
-	9 – Southeast Michigan	7.3		
10.4	10 – Detroit Metro	7.7		
9.2				
7.2	State of Michigan	8.3		
	Percent (%) 9.5 10.4 9.2	Percent (%)  9.5  7 - South Central  8 - Southwest  9 - Southeast Michigan  10.4  10 - Detroit Metro  9.2		

Prevalence of Current Asthma Among Adults With a Household Income of \$75,000 + <sup>৯.৮</sup>					
Prosperity Region	Percent (%)	Prosperity Region	Percent (%)		
1 – Upper Peninsula	10.4	7 – South Central	11.1		
2 – Northwest	-	8 – Southwest	7.4		
3 – Northeast	-	9 – Southeast Michigan	9.9		
4 – West Michigan	8.5	10 – Detroit Metro	8.8		
5 – East Central Michigan	4.3				
6 – East Michigan	7.9	State of Michigan	8.5		

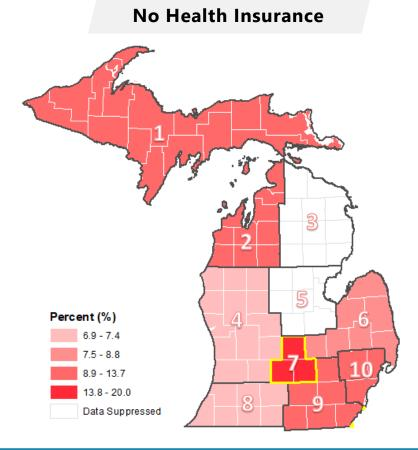


Data Notes: a Prevalence data taken from the 2012-2016 Michigan Behavioral Risk Factor Survey (MiBRFS). Prosperity region rate suppressed if sample size < 50 or if the relative standard error > 30.

## Adult Current Asthma by Insurance Coverage Status \*



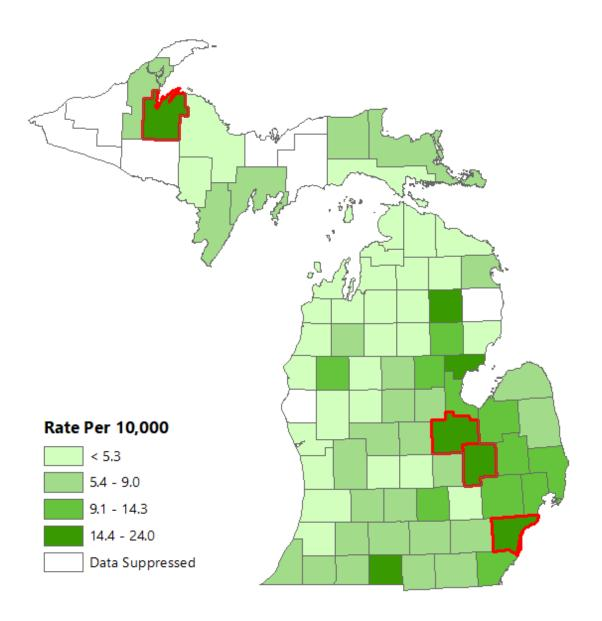
Prevalence of Current Asthma Among Adults with Health Insurance a						
Prosperity Region	Percent (%)	Prosperity Region	Percent (%)			
1 – Upper Peninsula	11.9	7 – South Central	10.6			
2 – Northwest	8.2	8 – Southwest	11.0			
3 – Northeast	11.3	9 – Southeast Michigan	10.9			
4 – West Michigan	10.8	10 – Detroit Metro	11.6			
5 – East Central Michigan	8.8					
6 – East Michigan	10.8	State of Michigan	11.0			



Prevalence of Current Asthma Among Adults without Health Insurance a,b, c					
Prosperity Region	Percent (%)	Prosperity Region	Percent (%)		
1 – Upper Peninsula	12.3	7 – South Central	20.0 *		
2 – Northwest	12.6	8 – Southwest	6.9		
3 – Northeast	-	9 – Southeast Michigan	11.5		
4 – West Michigan	7.4	10 – Detroit Metro	13.7		
5 – East Central Michigan	-				
6 – East Michigan	8.8	State of Michigan	11.1		

**Data Notes:** Individuals with health insurance include those indicating they have any kind of health care coverage, including health insurance, prepaid plans, such as HMOs, or government plans such as Medicare, or Indian Health Service. <sup>a</sup> Prevalence data taken from the 2012-2016 Michigan Behavioral Risk Factor Survey (MiBRFS). <sup>b</sup> Prosperity region rate suppressed if sample size < 50 or if the relative standard error > 30. <sup>c</sup> Prosperity regions defined as outliers (see page 2) are outlined in yellow on the map and indicated by an asterisk in the table.

## **Adult Asthma Hospitalizations**

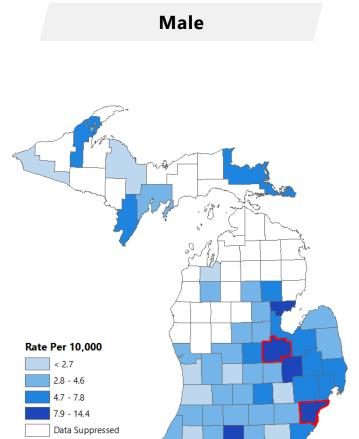


#### **Data Notes:**

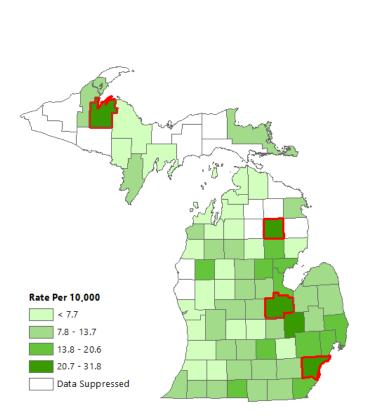
<sup>a</sup> Hospitalization data taken from the 2010-2014 Michigan Inpatient Database. <sup>b</sup> Rates are age-adjusted to the 2000 US Standard Population. <sup>c</sup> County rate suppressed if hospitalization count < 20. <sup>d</sup> Counties defined as outliers (see page 2) are outlined in red on the map and indicated by an asterisk in the table.

		<sup>,b</sup> (per 10,000) of ong Adults (Aged	
County d	Rate	County d	Rate
Alcona	_	Lake	9.7
Alger	-	Lapeer	9.5
Allegan	4.0	Leelanau	4.3
Alpena	6.4	Lenawee	5.4
Antrim	3.3	Livingston	3.7
Arenac	14.9	Luce	7.7
Baraga	16.4 *	Mackinac	4.7
Barry	6.9	Macomb	11.5
Bay	13.3	Manistee	3.9
Benzie	5.1	Marquette	3.5
Berrien	6.4	Mason	2.3
Branch	14.3	Mecosta	2.9
Calhoun	6.7	Menominee	8.3
Cass	5.4	Midland	6.7
Charlevoix	2.7	Missaukee	4.2
Cheboygan	4.1	Monroe	12.9
Chippewa	8.1	Montcalm	5.9
Clare	6.4	Montmorency	4.7
Clinton	5.0	Muskegon	3.9
Crawford	2.7	Newaygo	3.3
Delta	5.4	Oakland	11.0
Dickinson	4.2	Oceana	-
Eaton	7.1	Ogemaw	10.0
Emmet	5.0	Ontonagon	-
Genesee	15.7 *	Osceola	4.3
Gladwin	10.2	Oscoda	15.2
Gogebic	-	Otsego	2.4
<b>Grand Traverse</b>	4.5	Ottawa	2.7
Gratiot	8.9	Presque Isle	5.0
Hillsdale	8.6	Roscommon	5.3
Houghton	8.2	Saginaw	21.8 *
Huron	8.0	St Clair	12.7
Ingham	12.6	St Joseph	6.5
Ionia	3.1	Sanilac	8.0
losco	4.0	Schoolcraft	-
Iron	-	Shiawassee	5.7
Isabella	6.0	Tuscola	9.7
Jackson	6.5	Van Buren	4.8
Kalamazoo	5.7	Washtenaw	5.7
Kalkaska	3.6	Wayne	23.0 *
Kent	5.8	Wexford	7.4
Keweenaw	-	State of Michigan	11.1

## **Adult Asthma Hospitalizations by Sex**



			<sup>a,b</sup> (per 10,000) o		
			Adults by Sex (A		
County d	Male	Female	County d	Male	Female
Alcona	-	-	Lake	-	17.5
Alger	-	-	Lapeer	5.9	13.1
Allegan	2.2	5.7	Leelanau	-	7.4
Alpena	-	9.8	Lenawee	2.1	8.7
Antrim	-	4.8	Livingston	1.9	5.3
Arenac	9.8	20.2	Luce	-	-
Baraga	-	31.7 *	Mackinac	-	-
Barry	3.6	10.1	Macomb	7.6	15.1
Bay	7.8	18.3	Manistee	-	4.8
Benzie	-	8.3	Marquette	1.7	5.4
Berrien	3.1	9.5	Mason	-	-
Branch	9.7	19.7	Mecosta	-	4.5
Calhoun	4.3	8.9	Menominee	6.0	11.0
Cass	2.1	8.5	Midland	4.5	8.6
Charlevoix	-	4.5	Missaukee	-	8.1
Cheboygan	-	5.5	Monroe	7.5	17.9
Chippewa	6.8	9.8	Montcalm	3.0	9.2
Clare	_	10.5	Montmorency	-	_
Clinton	3.4	6.6	Muskegon	2.7	5.1
Crawford	-	-	Newaygo		4.8
Delta	4.2	6.4	Oakland	6.8	14.7
Dickinson	-	5.8	Oceana	-	-
Eaton	3.7	10.2	Ogemaw	4.6	15.4
Emmet	_	7.7	Ontonagon	_	_
Genesee	10.2	20.6	Osceola	-	4.5
Gladwin	4.5	15.8	Oscoda	_	28.9 *
Gogebic	0.0	-	Otsego	_	-
Grand					
Traverse	2.4	6.4	Ottawa	1.6	3.7
Gratiot	6.2	12.4	Presque Isle	-	-
Hillsdale	3.7	13.4	Roscommon	3.0	7.6
Houghton	5.2	11.1	Saginaw	13.8 *	29.2 *
Huron	3.7	12.3	St Clair	6.0	19.1
Ingham	7.3	17.4	St Joseph	3.9	8.9
Ionia	2.0	4.3	Sanilac	4.0	11.9
losco	-	6.2	Schoolcraft	-	-
Iron	-	_	Shiawassee	2.9	8.4
Isabella	3.9	8.0	Tuscola	5.6	13.7
Jackson	3.7	9.5	Van Buren	3.7	5.9
Kalamazoo	4.1	7.2	Washtenaw	3.0	8.2
Kalkaska	-	6.0	Wayne	14.4 *	30.8 *
Kent	3.6	7.7	Wexford	3.7	11.1
	5.0		State of	6.7	15.2
Keweenaw			Michigan	0.7	13.2

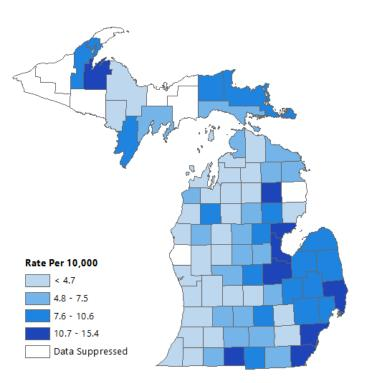


**Female** 

<sup>&</sup>lt;sup>a</sup> Hospitalization data taken from the 2010-2014 Michigan Inpatient Database. <sup>b</sup> Rates are age-adjusted to the 2000 US Standard Population. <sup>c</sup> County rate suppressed if hospitalization count < 20. <sup>d</sup> Counties defined as outliers (see page 2) are outlined in red on the map and indicated by an asterisk in the table.

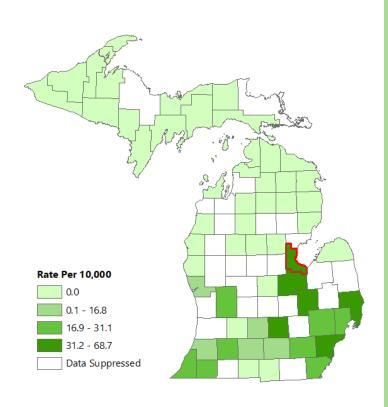
## Adult Asthma Hospitalizations by Race





			<sup>a,b</sup> (per 10,000)		
			Adults by Race		
County d	White	Black	County d	White	Black
Alcona	-	0.0	Lake	7.4	-
Alger	-	0.0	Lapeer	9.4	-
Allegan	3.8		Leelanau	4.3	0.0
Alpena	6.5	0.0	Lenawee	5.3	-
Antrim	3.3	-	Livingston	3.7	-
Arenac	14.2	-	Luce Mackinac	9.0	0.0
Baraga Barry	12.9	0.0	Macomb	5.8	0.0
Bay	6.9 12.3	0.0 68.7 *	Manistee	10.1 4.0	25.6 0.0
Benzie	5.2	- 00.7	Marquette	3.5	-
Berrien	4.4	19.4	Mason	2.3	0.0
Branch	14.9	0.0	Mecosta	2.8	-
	6.4	10.6		8.7	0.0
Calhoun Cass			Menominee Midland		0.0
Cass Charlevoix	4.4	20.0	Missaukee	6.8	-
	2.8	0.0		4.2	0.0
Cheboygan	4.2	0.0	Monroe	12.6	27.2
Chippewa	8.5	-	Montcalm	5.8	-
Clare	6.3	0.0	Montmorency	4.7	0.0
Clinton	4.6	-	Muskegon	2.4	12.6
Crawford	2.8	0.0	Newaygo	3.3	-
Delta	5.1	0.0	Oakland	8.6	27.6
Dickinson	4.3	0.0	Oceana	-	0.0
Eaton	6.7	13.4	Ogemaw	9.9	-
Emmet	5.0	0.0	Ontonagon	-	0.0
Genesee	10.3	38.6	Osceola	4.2	0.0
Gladwin	10.3	0.0	Oscoda	15.3	0.0
Gogebic	-	0.0	Otsego	2.5	0.0
Grand Traverse	4.2	-	Ottawa	2.6	-
Gratiot	9.3	0.0	Presque Isle	5.1	0.0
Hillsdale	8.7	0.0	Roscommon	5.2	-
Houghton	8.4	0.0	Saginaw	14.2	52.0
Huron	8.0	0.0	St Clair	11.7	48.5
Ingham	10.6	31.1	St Joseph	6.2	-
Ionia	3.2	-	Sanilac	8.0	_
losco	4.1	0.0	Schoolcraft	_	0.0
		0.0		5.6	0.0
Iron Isabella		0.0	Shiawassee Tuscola		-
Jackson	5.7 6.1	12.6	Van Buren	9.7 4.3	14.2
Kalamazoo	4.3	19.5	Washtenaw	4.0	20.3
Kalkaska	3.7	0.0	Wayne	12.0	40.8
Kent	4.2	16.8	Wexford	7.5	-
Keweenaw	-	0.0	State of Michigan	7.7	33.6

### **Black**

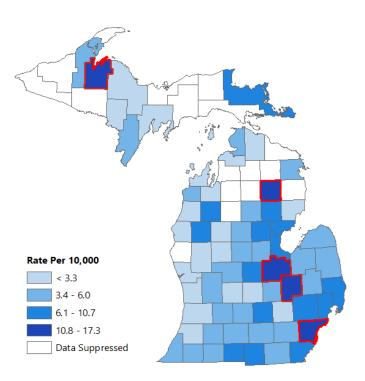


<sup>&</sup>lt;sup>a</sup> Hospitalization data taken from the 2010-2014 Michigan Inpatient Database. <sup>b</sup> Rates are age-adjusted to the 2000 US Standard Population. <sup>c</sup> County rate suppressed if hospitalization count < 20.

<sup>&</sup>lt;sup>d</sup> Counties defined as outliers (see page 2) are outlined in red on the map and indicated by an asterisk in the table.

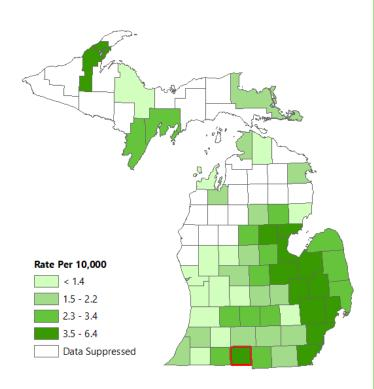
## Adult Asthma Hospitalizations by Age





			<sup>n,b</sup> (per 10,000) o ng Adults by Age		d
поѕрії	Age G		ig Adults by Age	Age Gr	
County d	18 - 64	65+	County d	18 - 64	65+
Alcona	-	-	Lake	9.3	-
Alger			Lapeer	5.5	4.0
Allegan	2.8	1.2	Leelanau	3.1	1.3
Alpena	4.5	1.9	Lenawee	3.8	1.6
Antrim	-	-	Livingston	2.3	1.4
Arenac	10.7	4.2	Luce	-	-
Baraga	12.3 *	-	Mackinac	-	-
Barry	4.1	2.9	Macomb	7.3	4.2
Bay	9.1	4.2	Manistee	2.9	-
Benzie	3.7	-	Marquette	2.2	1.3
Berrien	4.8	1.6	Mason	1.7	-
Branch	7.9	6.4 *	Mecosta	1.7	1.2
Calhoun	5.0	1.7	Menominee	5.6	2.8
Cass	4.2	1.2	Midland	4.2	2.4
Charlevoix	2.0	-	Missaukee	-	-
Cheboygan	2.8	1.3	Monroe	9.0	3.9
Chippewa	6.3	1.8	Montcalm	4.2	1.7
Clare	3.9	2.4	Montmorency	_	_
Clinton	3.2	1.9	Muskegon	3.2	0.6
Crawford	-	-	Newaygo	1.9	1.3
Delta	3.0	2.4	Oakland	6.8	4.2
Dickinson	3.1	-	Oceana	-	-
Eaton	4.4	2.8	Ogemaw	6.7	3.3
Emmet	3.5	1.5	Ontonagon	-	_
Genesee	11.8 *	3.8	Osceola	3.1	_
Gladwin	6.5	3.7	Oscoda	13.0 *	-
Gogebic	-	-	Otsego	-	_
Grand	2.0	4.6		4.0	0.0
Traverse	2.9	1.6	Ottawa	1.8	0.9
Gratiot	6.2	2.7	Presque Isle	-	-
Hillsdale	6.2	2.4	Roscommon	3.5	1.8
Houghton	4.1	4.0	Saginaw	16.1 *	5.7
Huron	5.2	2.8	St Clair	9.3	3.3
Ingham	9.4	3.2	St Joseph	4.2	2.3
Ionia	2.2	0.9	Sanilac	5.4	2.6
losco	2.7	1.2	Schoolcraft	-	-
Iron	-	-	Shiawassee	3.8	1.8
Isabella	3.9	2.2	Tuscola	5.9	3.8
Jackson	4.8	1.8	Van Buren	3.0	1.8
Kalamazoo	4.4	1.3	Washtenaw	4.1	1.6
Kalkaska	-	-	Wayne	17.2 *	5.8
Kent	4.4	1.4	Wexford	6.4	-
			State of		
Keweenaw	-	-	Michigan	7.9	3.2

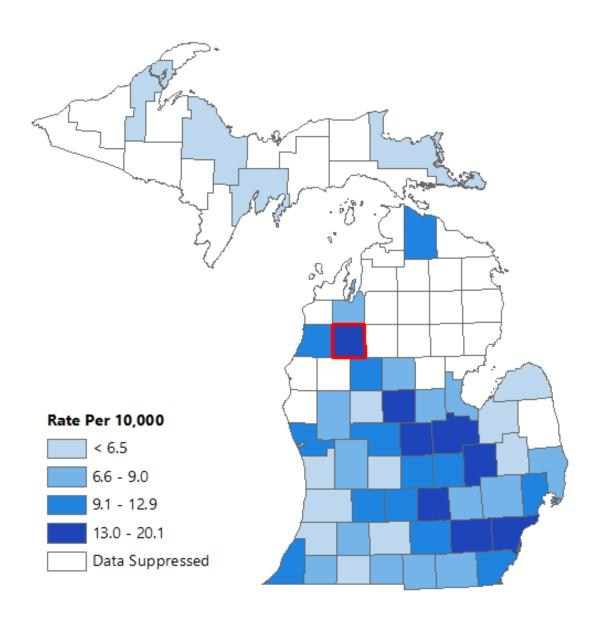
### **Aged 65+**



<sup>&</sup>lt;sup>a</sup> Hospitalization data taken from the 2010-2014 Michigan Inpatient Database. <sup>b</sup> Rates are age-adjusted to the 2000 US Standard Population. <sup>c</sup> County rate suppressed if hospitalization count < 20.

<sup>&</sup>lt;sup>d</sup> Counties defined as outliers (see page 2) are outlined in red on the map and indicated by an asterisk in the table.

## **Child Asthma Hospitalizations**



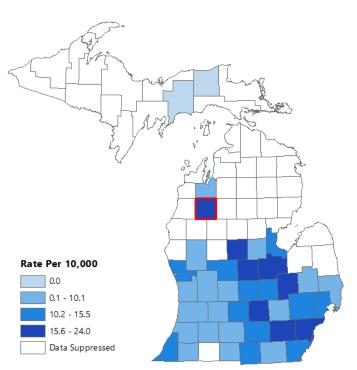
#### **Data Notes:**

<sup>a</sup> Hospitalization data taken from the 2010-2014 Michigan Inpatient Database. <sup>b</sup> Rates are age-adjusted to the 2000 US Standard Population. <sup>c</sup> County rate suppressed if hospitalization count < 20. <sup>d</sup> Counties defined as outliers (see page 2) are outlined in red on the map and indicated by an asterisk in the table.

		<sup>a,b</sup> (per 10,000) of ong Children (Age	
County d	Rate	County d	Rate
Alcona	-	Lake	-
Alger	_	Lapeer	5.8
Allegan	4.8	Leelanau	-
Alpena	-	Lenawee	7.2
Antrim	-	Livingston	7.8
Arenac	-	Luce	-
Baraga	_	Mackinac	-
Barry	9.1	Macomb	9.3
Bay	8.6	Manistee	9.4
Benzie	_	Marquette	5.5
Berrien	10.2	Mason	-
Branch	7.7	Mecosta	4.9
Calhoun	6.0	Menominee	-
Cass	7.0	Midland	7.6
Charlevoix	_	Missaukee	_
Cheboygan	11.0	Monroe	9.3
Chippewa	6.0	Montcalm	11.0
Clare	7.9	Montmorency	-
Clinton	10.9	Muskegon	11.1
Crawford	_	Newaygo	7.7
Delta	5.4	Oakland	8.9
Dickinson	-	Oceana	_
Eaton	12.9	Ogemaw	_
Emmet	-	Ontonagon	-
Genesee	14.2	Osceola	10.4
Gladwin	-	Oscoda	-
Gogebic		Otsego	-
Grand Traverse	7.4	Ottawa	3.9
Gratiot	17.3	Presque Isle	_
Hillsdale	6.7	Roscommon	-
Houghton	6.0	Saginaw	14.3
Huron	6.4	St Clair	7.7
Ingham	16.7	St Joseph	3.9
Ionia	5.2	Sanilac	_
losco	-	Schoolcraft	-
Iron	-	Shiawassee	9.8
Isabella	17.5	Tuscola	4.4
Jackson	11.4	Van Buren	6.0
Kalamazoo	7.9	Washtenaw	17.3
Kalkaska	-	Wayne	17.7
Kent	8.0	Wexford	20.1 *
Keweenaw	-	State of Michigan	10.9
		<b></b>	

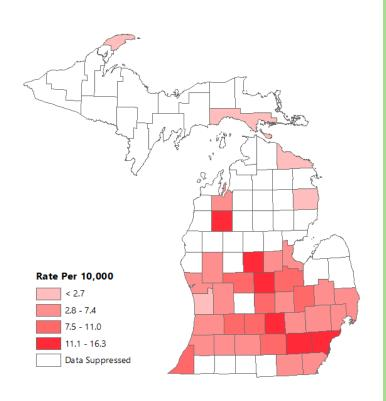
## **Child Asthma Hospitalizations by Sex**





Age-Adjusted Rates <sup>a,b</sup> (per 10,000) of Asthma					
Hospitaliz	ations	Among (	Children by Sex	(Aged	< 18) c, d
County d	Male	Female	County d	Male	Female
Alcona	-	0.0	Lake	-	-
Alger	-	-	Lapeer	6.8	4.7
Allegan	6.1	3.4	Leelanau	-	-
Alpena	-	-	Lenawee	8.1	6.3
Antrim	-	-	Livingston	9.8	5.8
Arenac	-	-	Luce	0.0	-
Baraga	-	-	Mackinac	-	0.0
Barry	10.1	8.1	Macomb	11.5	7.1
Bay	11.9	5.0	Manistee	-	-
Benzie	-	-	Marquette	-	-
Berrien	11.2	9.3	Mason	-	-
Branch	9.0	-	Mecosta	-	-
Calhoun	7.7	4.3	Menominee	-	-
Cass	9.0	-	Midland	9.3	5.9
Charlevoix	-	-	Missaukee	-	-
Cheboygan	-	-	Monroe	12.1	6.5
Chippewa	-	-	Montcalm	13.2	8.7
Clare	_	_	Montmorency	_	_
Clinton	12.2	9.4	Muskegon	15.5	6.6
Crawford	-	-	Newaygo	8.1	7.3
Delta	_	_	Oakland	11.0	6.8
Dickinson	_	_	Oceana	-	-
Eaton	14.7	11.0	Ogemaw	_	_
Emmet	_	-	Ontonagon	_	_
Genesee	18.0	10.1	Osceola		
Gladwin	-	10.1	Oscoda		
Gogebic			Otsego		
Grand			Otsego		
Traverse	9.3	5.4	Ottawa	5.0	2.7
Gratiot	20.6	13.8	Presque Isle	-	0.0
Hillsdale	11.3	_	Roscommon	_	_
Houghton	_	_	Saginaw	18.2	10.1
Huron	-	-	St Clair	10.0	5.2
Ingham	21.6	11.8	St Joseph	-	-
Ionia	6.7	-	Sanilac	_	_
losco	-	-	Schoolcraft	0.0	-
Iron	_	_	Shiawassee	12.4	7.0
Isabella	21.8	13.0	Tuscola		-
Jackson	13.5	9.1	Van Buren	6.4	5.6
Kallamazoo	8.5	7.3	Washtenaw	21.1	13.3
Kalkaska	-	-	Wayne Wexford	21.6	13.5
Kent	9.5	6.4	State of	23.9 *	16.3
Keweenaw	-	0.0	Michigan	13.4	8.4

### **Female**

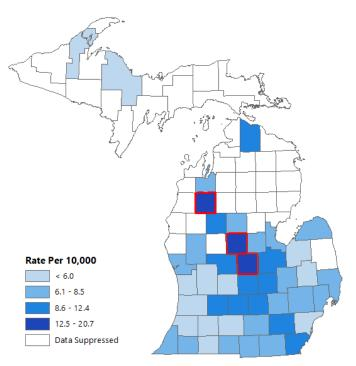


<sup>&</sup>lt;sup>a</sup> Hospitalization data taken from the 2010-2014 Michigan Inpatient Database. <sup>b</sup> Rates are age-adjusted to the 2000 US Standard Population. <sup>c</sup> County rate suppressed if hospitalization count < 20.

<sup>&</sup>lt;sup>d</sup> Counties defined as outliers (see page 2) are outlined in red on the map and indicated by an asterisk in the table.

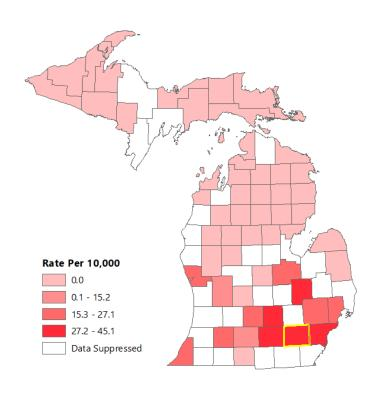
## **Child Asthma Hospitalizations by Race**

### White



			<sup>a,b</sup> (per 10,000) c Children by Race		
County d	White		County d	White	Black
Alcona	_	0.0	Lake	_	0.0
Alger	_	0.0	Lapeer	5.6	-
Allegan	4.5	-	Leelanau	_	0.0
Alpena	-	0.0	Lenawee	6.7	-
Antrim	-	0.0	Livingston	8.0	-
Arenac	-	0.0	Luce	-	0.0
Baraga	-	0.0	Mackinac	-	0.0
Barry	8.8	-	Macomb	6.7	23.5
Bay	8.5	-	Manistee	-	-
Benzie	-	0.0	Marquette	5.4	-
Berrien	6.3	22.4	Mason	-	-
Branch	7.6	0.0	Mecosta	-	0.0
Calhoun	5.2	9.2	Menominee	-	-
Cass	6.6	-	Midland	7.8	-
Charlevoix	-	0.0	Missaukee	-	0.0
Cheboygan	11.0	-	Monroe	9.0	-
Chippewa	-	0.0	Montcalm	10.3	_
Clare	7.7	0.0	Montmorency	_	0.0
Clinton	9.3	-	Muskegon	7.0	25.6
Crawford	-	0.0	Newaygo	7.8	0.0
Delta	-	-	Oakland	6.2	22.8
Dickinson	_	0.0	Oceana	_	-
Eaton	12.0	18.5	Ogemaw	_	0.0
Emmet	_	0.0	Ontonagon	_	0.0
Genesee	7.8	30.7	Osceola	9.0	0.0
Gladwin	_	0.0	Oscoda	_	0.0
Gogebic	_	0.0	Otsego	_	0.0
Grand Traverse	7.3	-	Ottawa	3.7	-
	100	0.0			0.0
Gratiot Hillsdale	16.6 *	0.0	Presque Isle	-	0.0
	6.4	-	Roscommon	- 0.7	0.0
Houghton Huron	5.7	0.0	Saginaw St Clair	8.7	27.0
Ingham	6.7	0.0 29.3	St Joseph	7.4 3.1	-
,	12.4			3.1	
Ionia	5.0	0.0	Sanilac	-	0.0
losco	-	0.0	Schoolcraft	-	0.0
Iron	-	0.0	Shiawassee	8.7	-
Isabella	18.5 *	-	Tuscola	4.2	-
Jackson	8.2	31.3	Van Buren	4.8	-
Kalamazoo	4.7	20.6	Washtenaw	11.4	45.1 *
Kalkaska	-	0.0	Wayne	5.8	31.9
Kent	6.0	15.2	Wexford	20.6 *	0.0
Keweenaw	-	0.0	State of Michigan	6.9	27.1

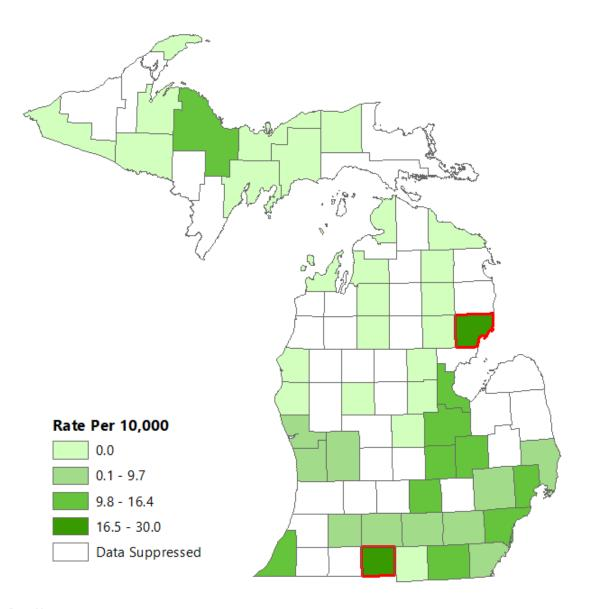
### **Black**



<sup>&</sup>lt;sup>a</sup> Hospitalization data taken from the 2010-2014 Michigan Inpatient Database. <sup>b</sup> Rates are age-adjusted to the 2000 US Standard Population. <sup>c</sup> County rate suppressed if hospitalization count < 20.

d Counties defined as outliers (see page 2) are outlined in red on the map of White individuals, outlined in yellow on the map of Black individuals, and indicated by an asterisk in the table.

## **Asthma Mortality**



#### **Data Notes:**

<sup>a</sup> Hospitalization data taken from the 2010-2014 Michigan Inpatient Database and includes both adult and children asthma mortality combined. <sup>b</sup> Rates are age-adjusted to the 2000 US Standard Population. <sup>c</sup> County rate suppressed if mortality count < 5. <sup>d</sup> Counties defined as outliers (see page 2) are outlined in red on the map and indicated by an asterisk in the table.

Age-A		Rates <sup>a,b</sup> (per 10,00 na Mortality <sup>c, d</sup>	)O) 
County e	Rate	County e	Rate
Alcona	-	Lake	-
Alger	0.0	Lapeer	-
Allegan	-	Leelanau	0.0
Alpena	-	Lenawee	10.9
Antrim	0.0	Livingston	-
Arenac	-	Luce	0.0
Baraga	0.0	Mackinac	-
Barry	-	Macomb	11.7
Bay	11.2	Manistee	-
Benzie	-	Marquette	13.1
Berrien	12.7	Mason	0.0
Branch	24.1 *	Mecosta	0.0
Calhoun	5.8	Menominee	-
Cass	-	Midland	0.0
Charlevoix	-	Missaukee	0.0
Cheboygan	-	Monroe	9.2
Chippewa	-	Montcalm	-
Clare	-	Montmorency	0.0
Clinton	-	Muskegon	5.0
Crawford	-	Newaygo	-
Delta	0.0	Oakland	9.6
Dickinson	-	Oceana	0.0
Eaton	-	Ogemaw	0.0
Emmet	0.0	Ontonagon	-
Genesee	11.7	Osceola	-
Gladwin	0.0	Oscoda	0.0
Gogebic	0.0	Otsego	-
Grand Traverse	-	Ottawa	6.7
Gratiot	0.0	Presque Isle	0.0
Hillsdale	0.0	Roscommon	-
Houghton	-	Saginaw	11.9
Huron	-	St Clair	-
Ingham	11.7	St Joseph	0.0
Ionia	-	Sanilac	16.3
losco	29.5 *	Schoolcraft	7.5
Iron	0.0	Shiawassee	-
Isabella	-	Tuscola	-
Jackson	6.3	Van Buren	-
Kalamazoo	7.9	Washtenaw	6.6
Kalkaska	0.0	Wayne	16.0
Kent	6.2	Wexford	-
Keweenaw	0.0	State of Michigan	9.8